Take care at the bridge due to moving water. Avoid the weir at Movanagher by using the canal on the

ակք	sxt access/egress point
Grade 1 moving water	pnilbbe9
Jetty with canoe step	22900A

from which birds feed their young.

special attention to deep pools, rich in young fish, Kingfishers - found along the river all year round. Pay

Kilrea with its attractive flower-bedded Diamond. Lodge is just half a mile from the busy market town of Beside the arched road bridge over the river, Portneal

Access Point 6 : Portneal Lodge

Grade 2 moving water is found downstream, below the sluice

Access Slipway and jetty with canoe step



small woodland birds and insects. It is a good place to mostly of Willow and Alder. Here you are likely to find Dense scrubby woodland, known as 'carr'. It consists

.meitemuent and rheumatism.

and collect eel oil which was used to cure many In past years local people came here to lay eel traps

Access Point 5: Portna

Paddlers must enter the canal on the west bank to avoid

ESSENTIAL INFORMATION:

Mext access/egress point 9km Paddling Grade 1 flat water

Access Slipway

butterflies and the Common Spotted Orchid. June) in Portglenone Forest. Orange Tip and Peacock Richly scented Bluebells, which bloom annually (April -

and coffee shop. guesthouse for short retreats, a repository, gift shop monks live a secluded, contemplative life. It has a Northern Ireland's only Cistercian monastery where our Lady of Bethlehem Abbey, founded in1948, is

Access Point 4: Portglenone









canoe

fisheries.

Access Point 9 : Agivey Bridge







British and Irish waters.

gatherers settled here.

.nomles to gniqqert

Access Point 12 : The Cutts

Buzzards soaring overhead.

Access Point 11: Camus

ni svil noitsluqoq shirds of the entire population live in

Common seals - one of the rarest seal species in the

River Bann around 9000 years ago, Mesolithic hunter

site of the oldest human settlement recorded in

Ireland. Having voyaged inland from the sea along the

Mountsandel (directly opposite this access point) is the

Access Point 13: Somerset Riverside Park

Salmon - leaping during their migration upstream to spawn.

navigable for boats. The cuts in the rock also enabled the river's bedrock to by-pass rapids, making the river

The Cutts' got its name because a passage was cut in the

Otters on the riverbank, Kingfishers on the river and

ritual site, dating from the Bronze Age/early Iron Age.

this access point. The same site may have been a pagan

Old Graveyard, approximately 1.6km downstream from

Cross in County Londonderry, can be viewed at Camus

The remains of Camus High Cross, the only Irish High



In the unlikely event of an Emergency use the following numbers: Police and Ambulance 999 (all phones) or 112 (all phones) and ask for the Coast Guard



of fortified settlements, important fords and rich

paradise". This section of the river was once the site

Agivey and declared it "not more beautiful to be in

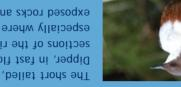
In 941AD, Murtough MacNeill, an Irish Prince, visited

Access Point 10: Drumaheglis Marina

Jownstream of the Agivey - be prepared for fast moving boats.

one of the powered watersports zones on the River starts

LOOK OUT FOT:



exposed rocks and tree roots. sections of the river,

distinctive yellow under-tail. The Grey Wagtail with its

be seen during the day, resting

Vilenoisecco nec tent - 219110

accommodate river traffic.

Isviws a bad ti za , bnalen

girder bridge was rare in

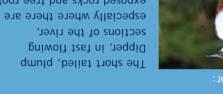
cidT .0261-0881 n99w19d crossed the River Bann

Macfin, a railway bridge

Just north of the marina, at

in riverbank burrows.

opening section to



* Note that mobile phone reception is unreliable in many areas.

Canoeing is an adventure sport and as such should be treated with respect. If you are new to the sport, it is advisable to join an organised club where expert coaching can be provided. (Details of clubs and courses can be found at www.cani.org.uk) When taking part in canoeing consider the following safety advice: 1. The Lower Bann is a navigational right of way - boats

- proceeding in opposite directions should pass each other port to port.
- 2. Be aware of the limitations and needs of larger craft that are restricted to deep water channels.
- 3. The Lower Bann is zoned for recreational purposes. Please note the zones indicated on the map - expect to deal with the wake of a fast boat.
- Wear adequate buoyancy in the form of a personal life jacket or buoyancy aid. Canoe buoyancy should be sufficient to keep the canoe afloat if you capsize.
- It is not recommended to canoe alone three boats is the minimum required for most rescues.
- Remember a canoe may be difficult to see from a larger 6. craft - carry a whistle.
- You do not need to be a strong swimmer, but you will need the water confidence to deal with a capsized boat and get ashore safely.
- 8. Wear adequate clothing, prolonged immersion in cold water leads to hypothermia - hypothermia can kill.
- 9. Consider attending a recognised training course, which explores skills, safety and environmental issues.
- 10. Carry and know how to use a map and compass.
- 11. Lough Beg can become rough in strong winds carrying rafting poles is a sensible precaution (rafted canoes are more stable in rough conditions).
- 12. Water levels can rise very quickly on the River when levels rise the areas above the weirs and flood gates become extremely dangerous - these are clearly marked on the map and should be avoided by inexperienced paddlers - for detailed information on the river and its levels contact: Rivers Agency: +44 (0) 28 7034 2357.
- 13. Leave details of your journey with a responsible adult.

ourist Information Centres/	Accommodation:
ntrim	T: +44 (0) 28 9442 8331
allymena	T: +44 (0) 28 2565 7161
allymoney	T: +44 (0) 28 2766 0230
Coleraine	T: +44 (0) 28 7034 4723
lagherafelt	T: +44 (0) 28 7963 1510
olice - non-emergency:	T: 0845 6008000
nformation Updates:	Any changes to the trail
	occur will be updated or
	site as we are made awa
	them. Please log on and
	what's old, what's new a
	what you thought of the
ANI:	www.canoeni.com
IITB:	www.discovernorthern
	Photography: Alan Pentland, CAA
	Design: g2 design

that may

our web

re of

and

trail!

ireland.com N, Think Studio

tell us

Disclament. The information on this guide may not be 100% accurate – it is designed to be used in conjunction with ar OSNI 1:50000 map. The publishers, authors and contributors can accept no responsibility for any loss, injury or inconvenience sustained by any person as a result of information or advice given in this guide.

Finding freedom in Northern Ireland on the Lower Bann **Canoe Trail**

STRETCHING FROM LOUGH NEAGH TO THE ATLANTIC OCEAN, THIS 58KM CANOE TRAIL PROVIDES A UNIQUE WAY TO EXPERIENCE THE BEAUTIFUL RIVER BANN. PASSING THROUGH CONSTANTLY CHANGING SCENERY THE TRAIL OFFERS CANOEISTS BOTH TRANQUIL WATERS AND SOME FASTER FLOWING SECTIONS.







The 58km Lower Bann Canoe Trail is a unique way to experience this beautiful river and is suitable for canoeing enthusiasts of all abilities.

.nseco cean.

water estuary of the River Bann and out into the

.7371 ni breyeverd wov ni eselq

Access Point 8: Carnroe

Mext access/egress point 2km

Access Point 7: Movanagher

Salmon, making their way downstream to the salt-

Presbyterian (or Covenanter) minister in Ireland took

Martin as the first Reformed The ordination of Reverend W. .nette of Drumalorchan.

protected by the Norman

strategic river crossing,

Vow Ferry. It was once a

Up-river from Carnroe is the

protect this important river

They were constructed to

date back to c.500-1000AD.

raths (some now destroyed)

fortified enclosures and

To seires s'redenevom

The river is steeped in history dating back to Mesolithic times. From the trail's head at Toome, the river flows into Lough Beg - a beautiful area that is rich in wildlife. From Lough Beg it narrows at Newferry and acts for most of its length as the boundary between counties Londonderry and Antrim. On entering its last stretch towards the Atlantic Ocean it passes through the town of Coleraine. The trail finishes at Ballywoolen beside a beautiful nature reserve owned by the National Trust and approximately 1.5 km from the Barmouth.

We hope this guide will be a useful trip-planning tool, highlighting the access/egress points and useful facilities ranging from parking to toilets.

Enjoy the trail! Happy paddling!

Please note: There are 5 weirs and 3 sluice gates on the river which can be extremely dangerous. However, at all times it is possible to safely paddle into the navigation channels to avoid the weirs and sluice gates. All of these are clearly indicated on the map.

Also, be aware that sea-going vessels use the stretch of river between the Atlantic Ocean and Coleraine docks.

Access Point 1: Toome

Toome is among the earliest hunter-gatherer sites in Ireland. Archaeological evidence names it as one of the island's first human settlements.

Eels - at this stage in their life-cycle they are yellow/ brown in colour and found feeding on invertebrates and maturing in Lough Beg.

Access	Slipway and jetty with	canoe/ste
Paddling	Grade 1 flat water	
ess/egress point	7km	

- Lough Beg is very exposed. Take care crossing during
- variety of islands.
- Avoid landing on the west bank of Lough Beg especially during the over-wintering bird season from October - March

Access Point 2: Newferry West

This site is designated as an Area of Special Scientific Interest due to its deposits of Diatomite, used in the 1940s for products such as dynamite and gramophone records!

Icelandic Whooper Swans migrating annually to Lough Beg in October and departing in April. Irish Lady's Tresses Orchid - named for its resemblance to the ringlets of an Irish maiden!

Access Slipway and jetty with canoe step

ESSENTIAL INFORMATION:

Access Point 3: Newferry East

Church Island is home to a number of 'rag trees' - trees covered with scraps of clothing. It is said that a troubled person's ailment will disappear when a piece of their clothing, hung on a tree, rots away.

Breeding Waders including Redshank, Lapwing, Snipe and Curlew. Coarse Fish including Roach, Bream, Perch and Pike.

Access	Slipway			
Paddling	Grade 1 flat water			
t access/egress point	6km			
ENTIAL INFORMATION:				
Water skiers and anglers also use this site - be aware of				

Access Point 14: Christie Park

Pre-plantation Coleraine was noted for a large 13th century Dominican Monastic settlement, known as St Mary's Abbey, located on the opposite bank near the Bann Bridge.

Mute Swans - very large white swans with long S-shaped necks and orange bills with black at the base. By law, it is an offence to intentionally injure, take or kill a wild swan.

Next access/egress point	

Access Point 15: Coleraine Marina

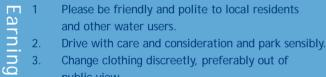
Situated beside the Coleraine Borough Council's stunning offices, the marina is just downstream of the railway bridge spanning the river.

Reed Beds - found along the river's edge. In certain parts of the country these reeds are still harvested for thatching.

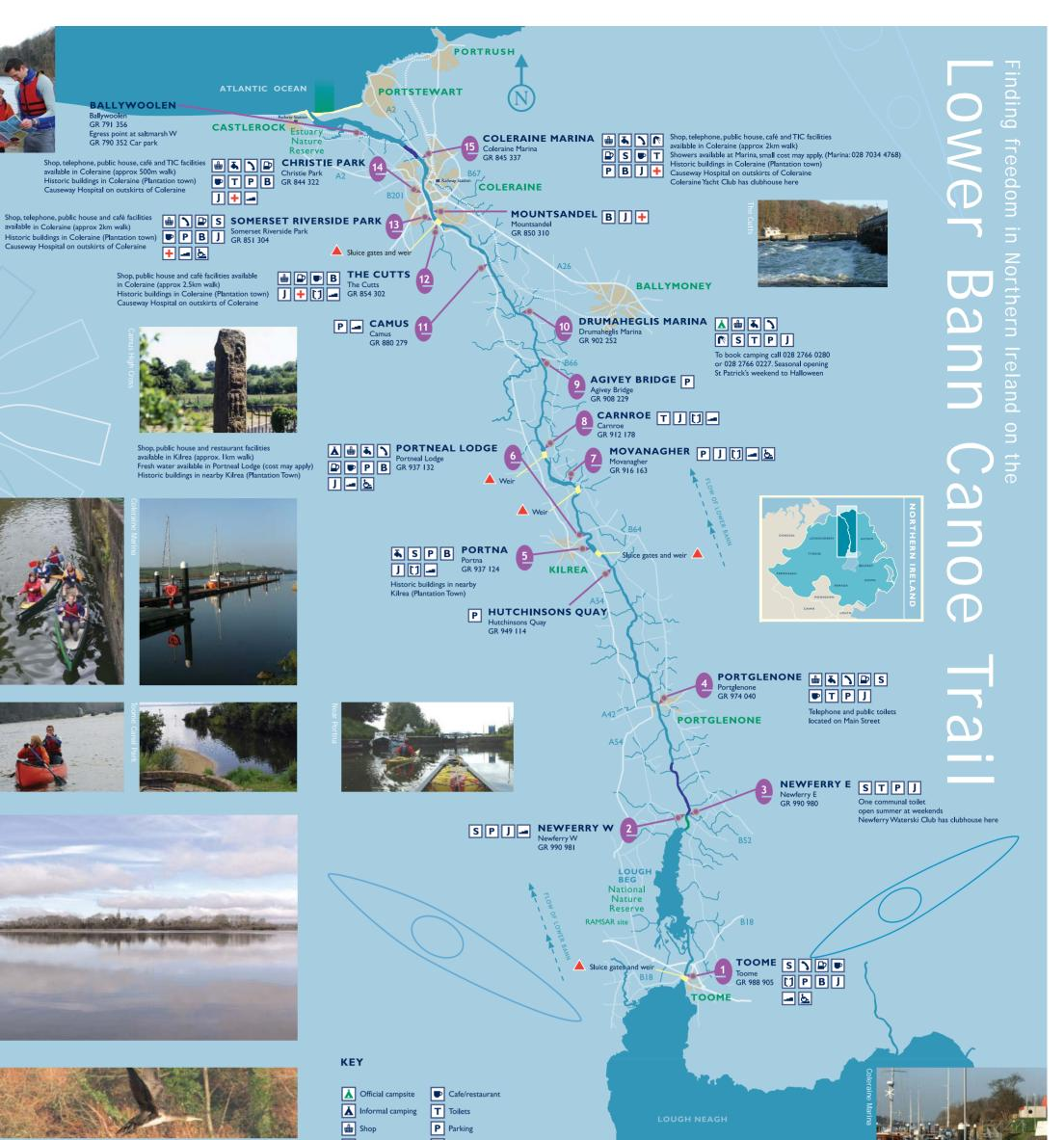
Slipway

Access: Ballywoolen

This is the last point on the Lower Bann Canoe Trail.



Change clothing discreetly, preferably out of 3 public view.




Welcome

- Minimise your impact on the natural environment and use recognised access points. Be sensitive to wildlife and other users regarding 6.
- the level of noise you create. 7. Observe wildlife from a distance and be aware of

Gain permission before going on to private property.

- sensitive times such as nesting or over wintering.
- 8. Maintain positive, co-operative relationships with other water users and landowners.
- 9 Please keep clear of anglers, friendly communication can create a positive reaction.
- 10. Follow the 'Leave no Trace' principles. For more information visit www.leavenotraceireland.org.
- 11. Keep the numbers in your party consistent with safety, the nature of the water conditions and the impact on your surroundings.



OSNI DISCOVERER SERIES MAPS NEEDED: COLERAINE: 1:50,000 Sheet 4 BALLYMONEY: 1:50,000 Sheet 8

•	Fresh water	В	Historical building/ruins	
3	Telephone	J	Jetty	
1	Shower	+	Hospital - AE	
	Public house	[1	Lock gates	
С	Clubhouse		Canoe Step	
S	Slipway	<u>b</u>	Ramp	
Town facilities include shops, banks, post offices and restaurants.				
Water skiing zone				
Personal watercraft				
GR	Grid reference			
Railway				
Estuary Nature Reserve: The Estuary is designated by the EL as a Special Area of Conservation. It is also a National Trust				

Nature Reserve and an Area of Special Sc

Lough Beg Nature Reserve: Lough Beg is designated as an EU Special Protection Area, an Area of Special Scientific

nally important wetland

Please avoid disturbance at all times.

nterest and is an internati









A land of tranquil beauty shaped by legend and tradition, Ireland's waterways can provide a unique experience for everyone. The natural environment provides excellent opportunities to participate in a huge range of sightseeing, cultural and outdoor activities. High adventure or total relaxation, the options on Ireland's inland waterways are endless. Waterways Ireland manages 7 inland navigation systems on the island of Ireland. All in all it is responsible for some 1,000km of waterway.

The Lower Bann, with canal sections, is navigable from Lough Neagh to the sea. With a fall of 12.5metres along its length and long stretches of open water. Managed by Waterways Ireland the Lower Bann navigation is very popular with watersports enthusiasts, anglers and cruisers alike with a zoning system in place to accommodate varied interests. Access from the sea by both cruiser and sailing vessel is encouraged and the rural stretches of water have no commercial traffic, making it a truly peaceful waterway.

For further details on the Lower Bann navigation or on Waterways Ireland visit our website at www.waterwaysireland.org



Å

Overnight camping may be permitted at Portneal Lodge (a small fee charged). To camp at Portneal Lodge please telephone: Portneal Lodge: +44 (0) 28 9541 4444.

Drumaheglis Marina is situated on the eastern shore of the Lower Bann and is approximately 45km from Toome by canoe (45 mins by car). Please call +44 (0) 28 2766 0280 or +44 (0) 28 2766 0227 for further information.

D	Site	Parking	Toilets	Showers	Water	Facilities near by
	Portneal Lodo	ge •			•	Kilrea village
	Drumaheglis Marina					Ballymoney town

For insurance purposes these companies will only allow you to hire their boats if you have a minimum of a BCU Level 2 coach award (or equivalent) for the craft that you wish to use, otherwise you will need to hire a qualified instructor. Bluelough offer a 50% discount to all CANI, ICU, BCU, SCA and WCA members!

This leaflet has been produced by CANI and CAAN.



The Canoe Association of Northern Ireland is the governing body for canoeing in Northern Ireland. Email: office@cani.org.uk Website: www.cani.org.uk



for Northern Ireland

This project has receive

The Countryside Access and Activities Network is responsible for the strategic development and management of countryside recreation across Northern Ireland. Email: info@countrysiderecreation.com Website: www.countrysiderecreation.com

Both CANI and CAAN endorse the principles of 'Leave no Trace'.



financial support from:

Ireland 1:50 000 map with the permission of the Controller of Her Majesty's Stationery Office, © Crown Copyright 2008. Permit no 70102.

This project has also been supported by:



